New South Kitchener Elementary School Boundary Review





SITE PLAN LEGEND



SITE PLAN DATA CHART

Assigned Astress 670 THOMAS SLEEDR, KITCHENER						
Zoning	I-1 NEGI	COURS (CCC).	-			
SITE DATA	*	Metric	Imperial			
Lot Area		29,807.0 sqn	220,540 sqf			
Building Area	13.9%	4,541.4 sqm	44,577 act			
Pavement / Hard Surface	31.0%	9335.5 sqm	100,406 sqt			
I medicanced from	54.3%	68 500 5 percent	175 776 act			

BUILDING DATA	Meximum	Provided
Gross Floor Area	- C	5099 sgm
Level 1 - School	5	3544 agn
Level 1 - Daycare	5	405 agm
Level 2 - School	S	1850 agm
Building Height	10.5 m	9.7 m
Liesel 1 Roof Height	33 - 9	5.7 m
	10 0	

PARKING DATA	Required	Provided
Parking Speces	43	76
Standard	7.	72
EV		
Bartler Free (Type-A)	1 1	8 11
Sarrier Free (Type-D)	1	3 31
Bicycle Parking		. 04
Type A - Coverad	2 77	34
Type B - Not Covered	Singapore .	
SETBACKS	Required	Provided
NORTH (Rest)	7.5m	69.2m
SOUTH (Front)	0.0m	18.3m
WEST (Side)	6.0m	11.7n
EAST (Side)	6.0m	50.9m

What is a Boundary Review?

- A public process used to change school boundaries
- Guided by Administrative Procedure 4991
- Conducted through a Boundary Review Committee (BRC)
- BRC includes family/caregiver representatives from each affected school
- Trustees approve the final recommendation of the review

Purpose of this Review:

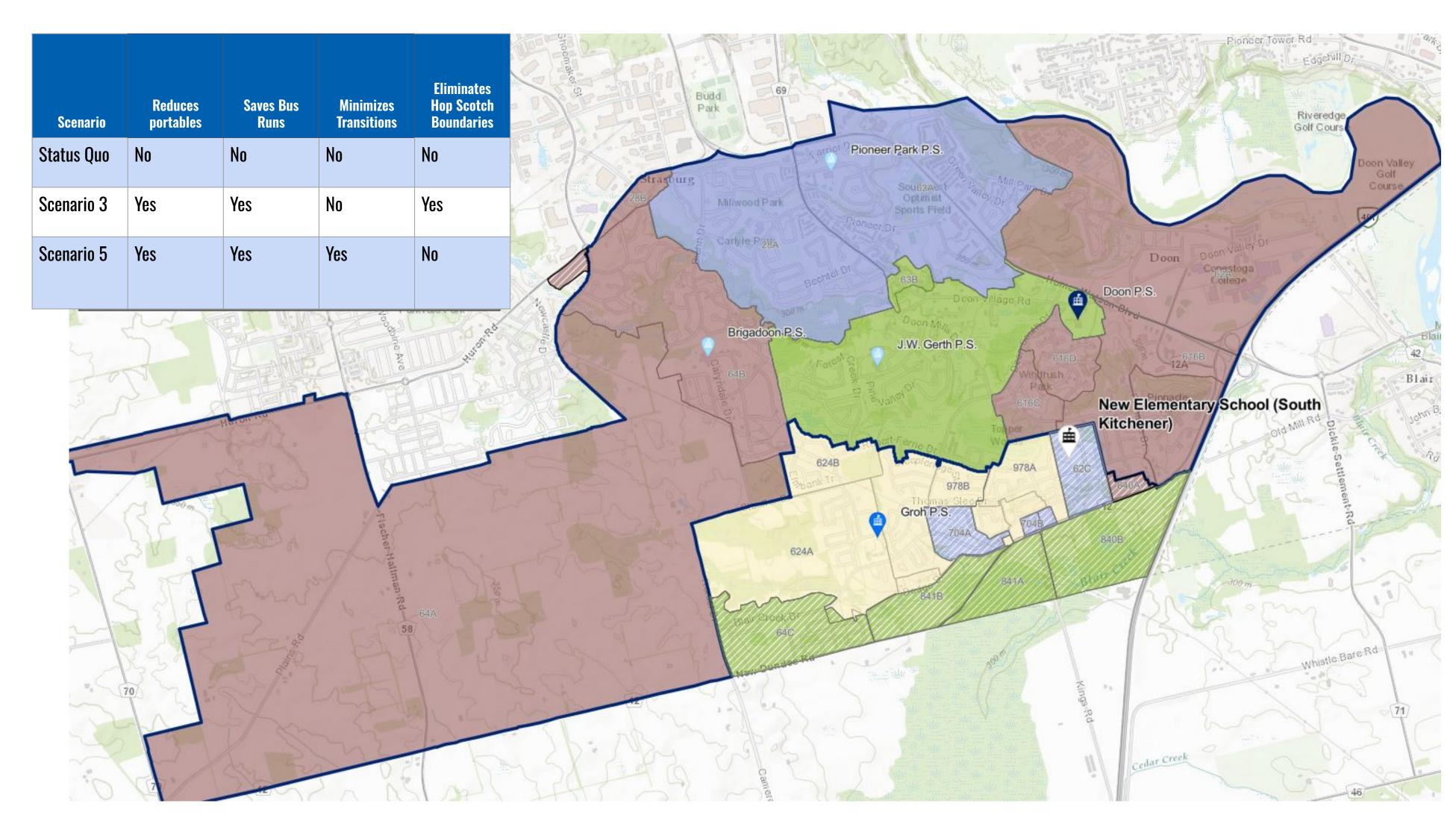
- Establish an attendance area boundary for the new JK-8 school to be constructed at 670 Thomas Slee Drive
- Relieve enrolment pressure at Groh PS

School Involved:

- Brigadoon PS
- Doon PS
- Groh PS
- JW Gerth PS
- Pioneer Park PS



New South Kitchener Elementary School Boundary Review Status Quo Scenario



New South Kitchener School Background

The need for a new elementary school in the Ormston development was identified in 2014 after the completion of a boundary review to address imbalances in South Kitchener.

This was prior to the opening of Groh Public School in 2017.

Groh's enrolment grew rapidly and there are now 16 portable classrooms on the site. This is despite the effort to designate much of the growth in the area as 'Development Areas' and assigning it to other schools.

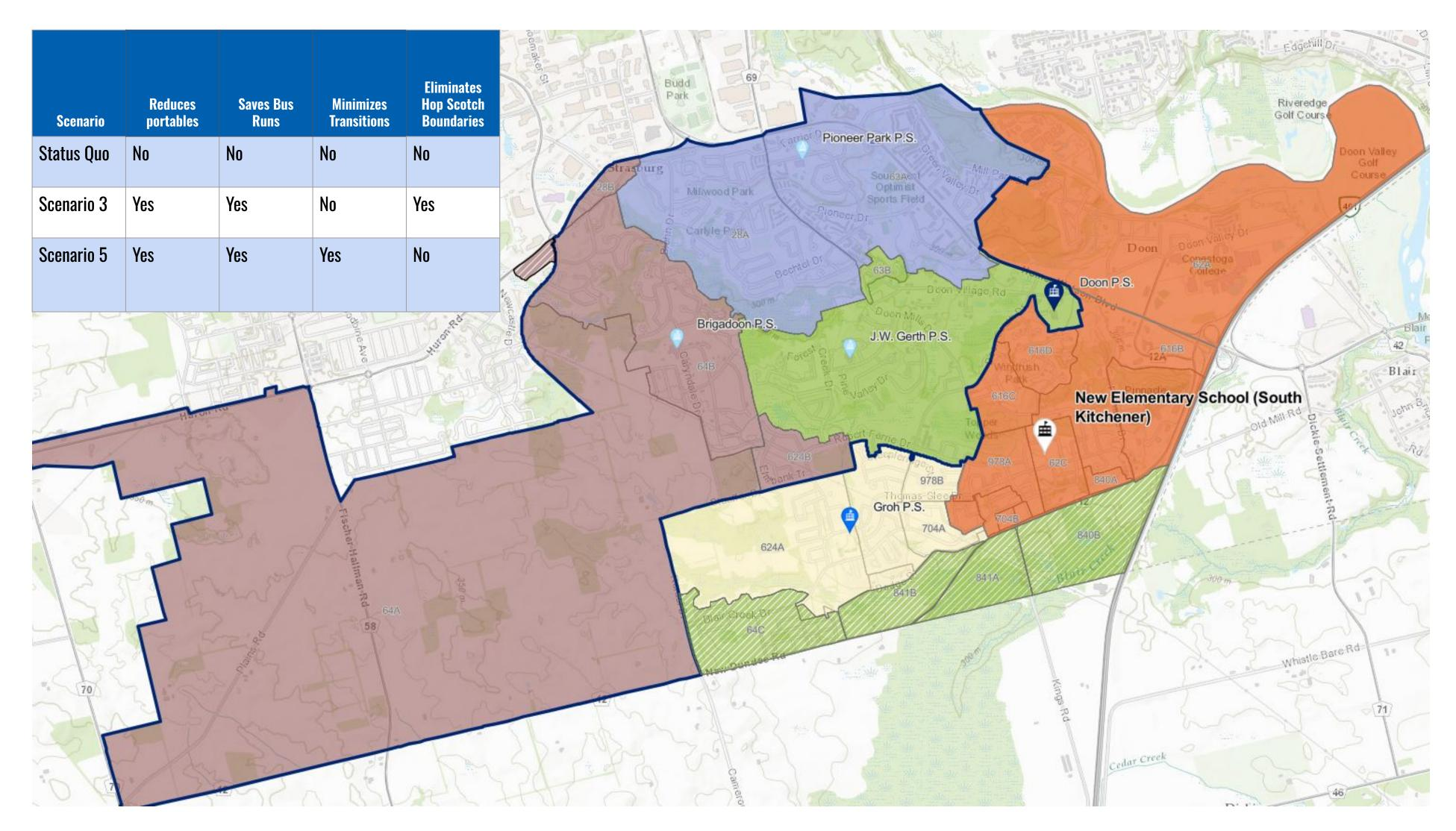
In 2020 the WRDSB obtained Ministry of Education funding approval to move forward with the new elementary school.

In 2024 we obtained Site Plan Approval from the City of Kitchener to begin construction.

STATUS QUO School		2025	2026	2027	2030	2035	UTILIZATION		
	Cap						2025	2030	2035
Brigadoon Public School	495	585	590	600	640	635	118%	129%	128%
Doon Public School	331	420	445	460	490	465	127%	148%	140%
Groh Public School	597	940	955	960	945	945	157%	158%	158%
J.W. Gerth Public School	582	515	570	630	705	705	88%	121%	121%
Pioneer Park Public School	294	420	430	440	405	400	143%	138%	136%



New South Kitchener Elementary School Boundary Review Recommended Scenario (3)



Description

New School Boundary

- All of Brigadoon East now part of new school boundary
- Doon South V DA reassigned from Pioneer Park to new school boundary
- Area east of Southridge Drive and George Ayres Drive reassigned from Groh PS to new school

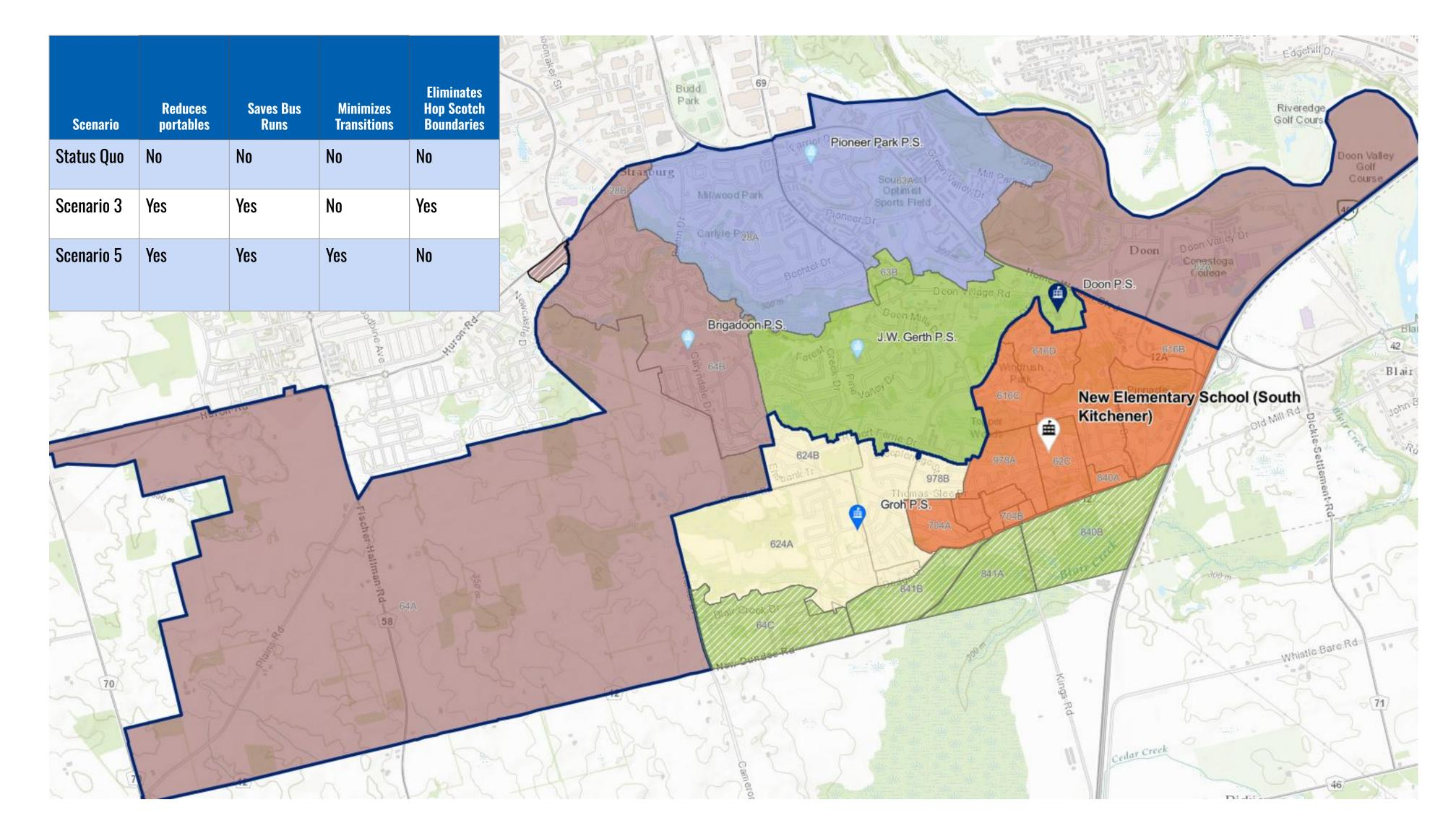
Recommendations

- New school opens JK-7 in September 2025 with Regular Track program (no FI)
- All existing Grade 7s remain at their existing school for Grade 8
- Groh 624B existing JK-5 redirected to Brigadoon PS for JK-6
- Groh 624B existing Grade 6 redirected to Doon PS for Grade 7
- Groh 624B existing Grade 7 remain at Groh PS for Grade 8
- Brigadoon East JK-6 all redirected to the new school
- Brigadoon East existing Grade 7 remain at Doon PS for Grade 8
- FI students may remain at their current school, transportation not provided

SCN 3 School		2025	2026	2027	2030	2035	UTILIZATION		
	Cap						2025	2030	2035
Brigadoon Public School	495	475	455	445	445	440	96%	90%	89%
Doon Public School	331	380	400	410	415	385	115%	125%	116%
Groh Public School	597	735	745	750	700	695	123%	117%	116%
J.W. Gerth Public School	582	520	570	630	705	705	89%	121%	121%
Pioneer Park Public School	294	325	315	315	275	270	111%	94%	92%
New School	591	430	480	520	645	690	73%	109%	117%



New South Kitchener Elementary School Boundary Review Recommended Scenario (5)



Description

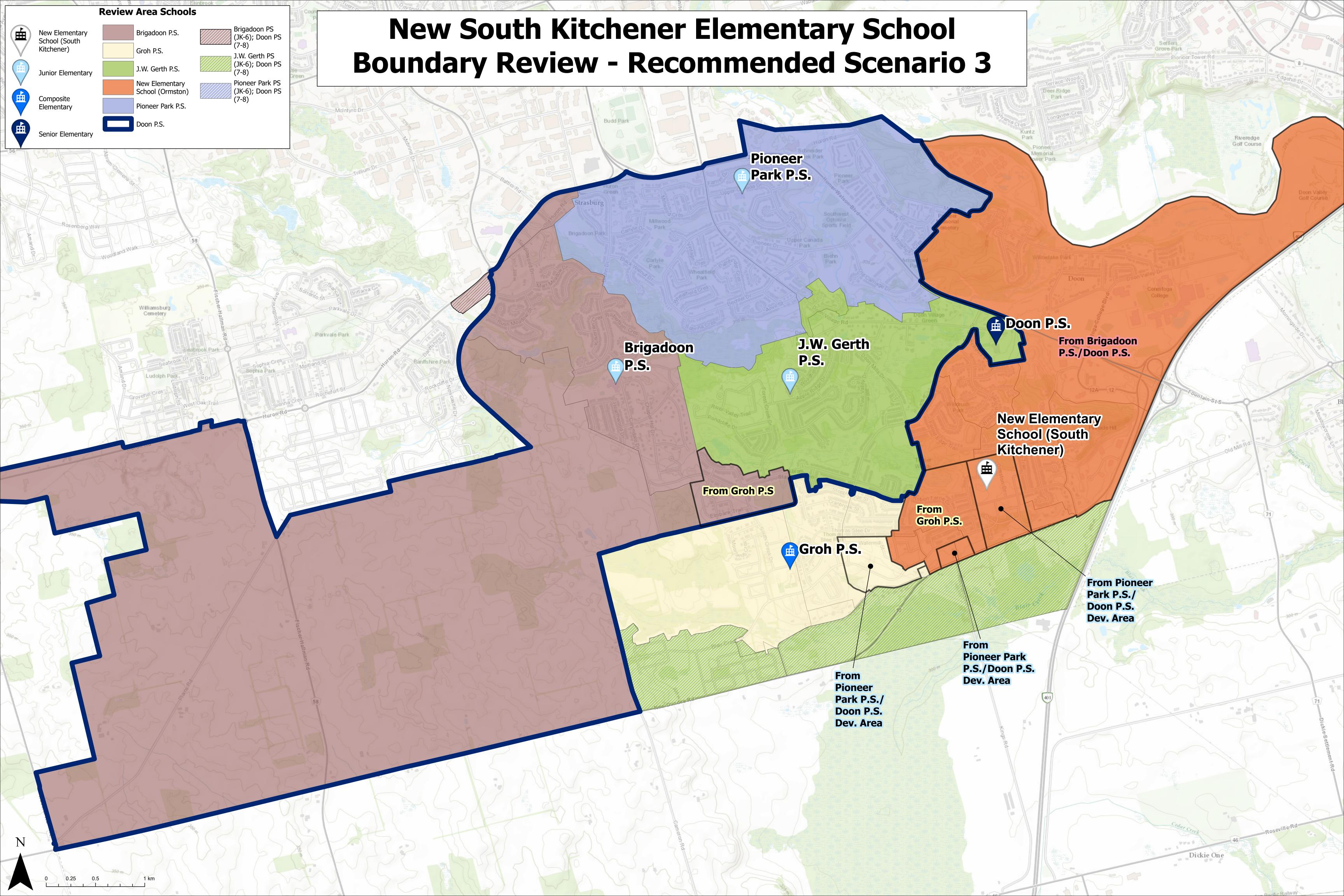
New School Boundary

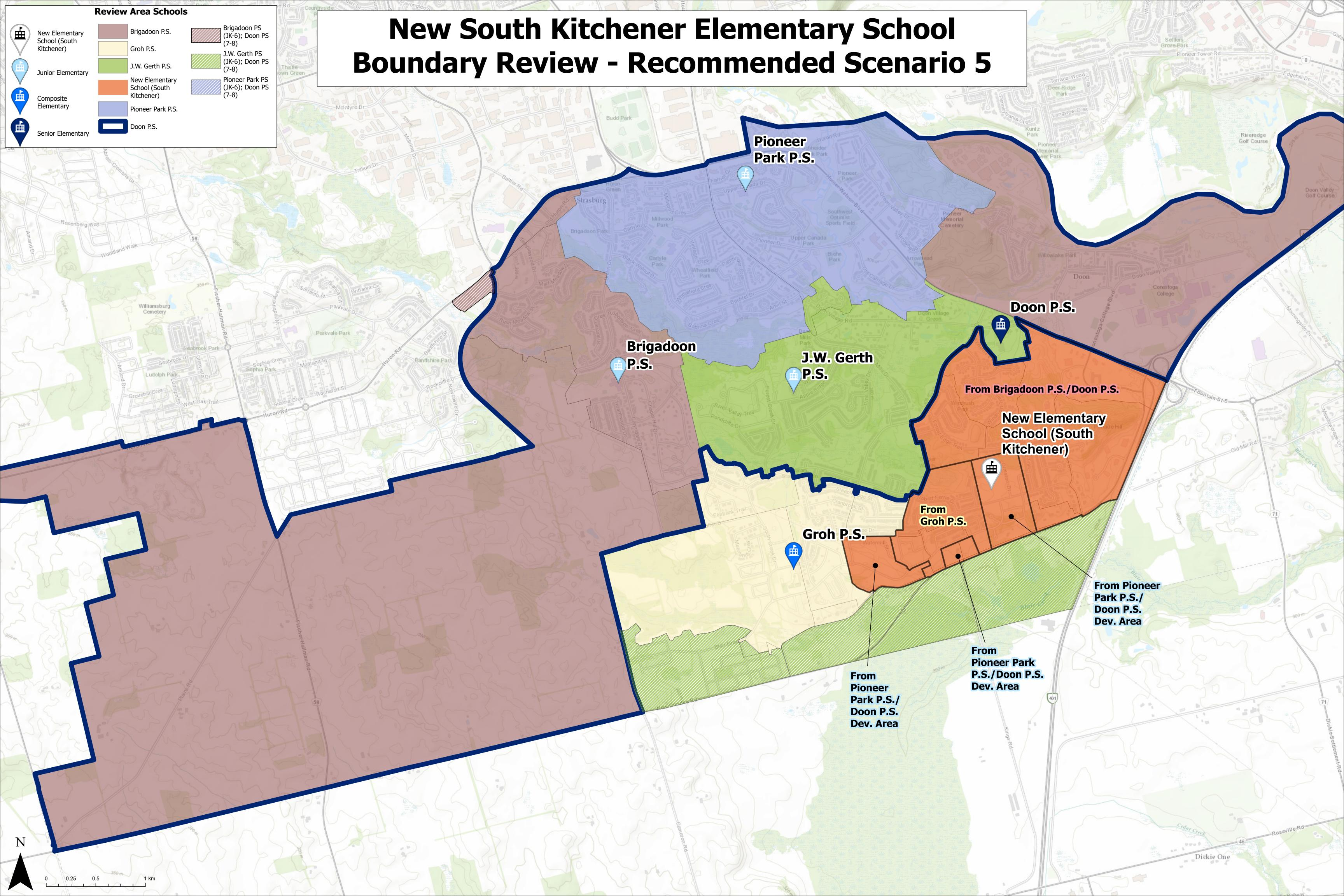
- Brigadoon East south of Homer Watson now part of new school boundary
- Doon South V DA reassigned from Pioneer Park to new school
- Doon South II DA reassigned from Pioneer Park to new school
- Area east of Southridge Drive and George Ayres Drive reassigned from Groh PS to new school

Recommendations

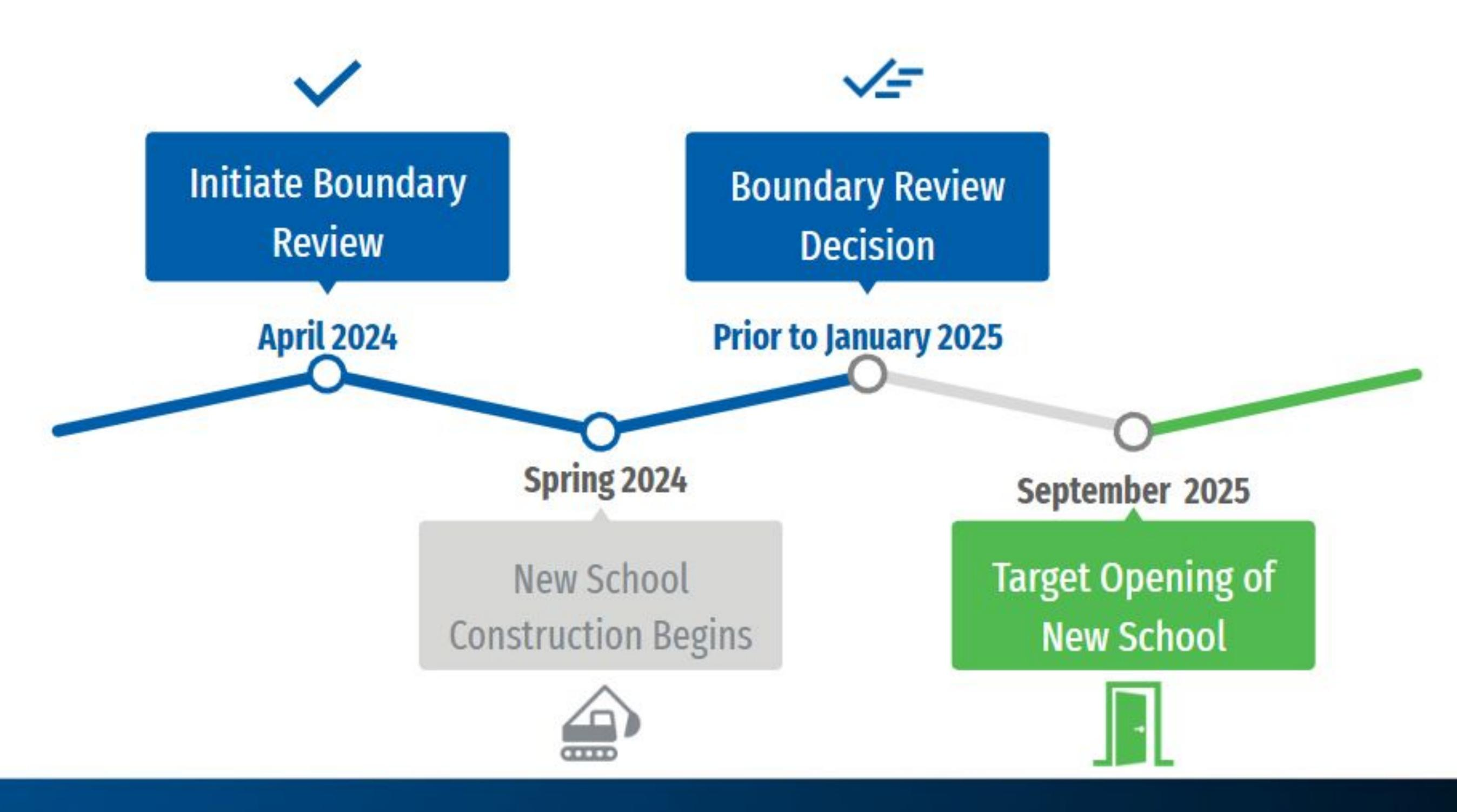
- New school opens JK-7 in September 2025 with Regular Track program (no FI)
- All existing Grade 7s remain at their existing school for Grade 8
- FI students may remain at their current school, transportation not provided

SCN 5 School		2025	2026	2027	2030	2035	UTILIZATION		
	Сар						2025	2030	2035
Brigadoon Public School	495	485	470	460	475	470	98%	96%	95%
Doon Public School	331	370	395	415	420	395	112%	127%	119%
Groh Public School	597	815	825	825	780	775	137%	131%	130%
J.W. Gerth Public School	582	520	570	630	705	705	89%	121%	121%
Pioneer Park Public School	294	325	315	315	275	270	111%	94%	92%
New School	591	355	405	440	540	570	60%	91%	96%





Boundary Review Key Dates





Add your questions, comments, priorities, concerns here or use our online form

